EXPLANATORY MEMO



OFFICIAL COMMUNITY PLAN BYLAW, 2005, No. 2600 AMENDMENT No. 8, 2016, BYLAW No. 3008

The purpose of Bylaw No. 3008 is to amend the Official Community Plan in order to incorporate key recommendations from the recently completed Environmentally Sensitive Areas (ESA) Mapping Study. The recommendations manifest themselves in the following amendments:

- 9.0 Environmental Protection revised policies reflecting the ESA Mapping Study
- 17.9 Development Permit Area Guidelines revised guidelines for ESA's
- Schedule "E" Environmentally Sensitive Areas Map revised map showing sensitivity values reflecting the ESA Mapping Study
- Schedule "F" Watercourse Classification Map new, dedicated map showing fisheries watercourse classifications (formerly part of the ESA map)



OFFICIAL COMMUNITY PLAN BYLAW, 2005, No. 2600 AMENDMENT No. 8

BYLAW NO. 3008

A Bylaw to amend City of Langley Official Community Plan Bylaw, 2005, No. 2600.

The Council of the City of Langley, in open meeting assembled, enacts as follows:

1. Title

(1) This bylaw shall be cited as the "City of Langley Official Community Plan Bylaw, 2005, No. 2600 Amendment No. 8, 2016, No. 3008".

2. Amendment

- (2) The City of Langley Official Community Plan Bylaw, 2005, No. 2600 is hereby amended:
 - (a) by deleting the "Map Schedules" section from the Table of Contents and replacing it with a new section as follows:

Map Schedules

"A"	Land Use Designation Map	62
"B"	Road Network Map	63
"C"	Future Transit Network Map	64
"D"	Parks & Open Space Map	65
"E"	Environmentally Sensitive Areas Map	66
"F"	Watercourse Classification Map	67
"F"	Water Distribution System Map	68
"G"	Sanitary Sewer System Map	69
"H"	Storm Drainage System Map	70

- (b) by adding "Environmentally Sensitive Areas Mapping Study (2016)" after "Parks, Recreation and Culture Master Plan" in the bulleted list in Section 1.2 Background.
- (c) by deleting Section 9.0 Environmental Protection and replacing it with a new Section 9.0 Environmental Protection as follows:

9.0 ENVIRONMENTAL PROTECTION



2016 ESA Mapping Study

Lisgand On V. Languy Bundary Rainey Rainey And Characteristics Rainey And Characteristics And Characteristi

Sensitive Ecosystem Inventory-2016 ESA Mapping Study

9.1 Background

The City of Langley is a compact, highly urbanized municipality situated in the Lower Fraser Valley. The City is bisected by the Nicomekl River, a meandering watercourse that discharges into Mud Bay. Several fish-bearing streams drain into the Nicomekl River. The Nicomekl Floodplain and the riparian areas associated with its tributary creeks comprise the City's most significant ecological assets.

The City of Langley, with the assistance of Diamond Head Consulting and Zoetica Environmental Research Services, completed an Environmentally Sensitive Areas Mapping Study in 2016. The Study comprehensively mapped and classified sensitive ecosystems while advancing recommendations that form the basis of the policies quidelines for the protection and enhancement of environmentally sensitive areas found in this plan.

9.2 Policies

Policy 9.2.1

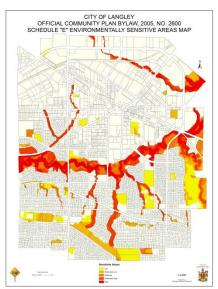
⇒ Protect and enhance environmentally sensitive areas and watercourses identified in the Environmentally Sensitive Areas Map (Schedule "E") and the Watercourse Classification Map (Schedule "F").

Policy 9.2.2

⇒ Require Development Permits for properties affected by environmentally sensitive areas in accordance with Section 17.9 of this plan.

Policy 9.2.3

⇒ Prioritize protection and enhancement of Environmentally Sensitive Areas based on sensitivity values in accordance with Schedule "E" and the ESA Mapping Study.



Environmentally Sensitive Areas Map Schedule "E"



Watercourse Classification Map Schedule "F"

Policy 9.2.4

⇒ Streamside development applications shall meet the minimum setbacks under "Riparian Areas Regulation" simple assessment methods (see Section 17.9.4 of this bylaw) for the stream classifications in Schedule "F".

Policy 9.2.5

⇒ Where the minimum setbacks prescribed in Policy 9.2.4 are not accepted, streamside setbacks shall be determined by a Qualified Environmental Professional (QEP) in accordance with the "Riparian Areas Regulation".

Policy 9.2.6

 □ Land use planning and development review shall reflect watershed plans and Integrated Storm Water Management Planning.

Policy 9.2.7

⇒ Pursue habitat enhancement projects in partnership with conservation groups and other government agencies.

Policy 9.2.8

⇒ Encourage LEED certified (Leadership in Energy and Environmental Design) building projects.

Policy 9.2.9

➡ Monitor environmental change using assessment criteria and performance indicators in accordance with the ESA Mapping Study.

Policy 9.2.10

⇒ Acquire high value ESA's not currently in the parks and open space system in accordance with the ESA Mapping Study. (d) by deleting the Section 17.9 Environmentally Sensitive Areas from the Development Permit Area Guidelines and replacing it with the following:

Designation Criteria:

• Establishment of objectives for the protection of the natural environment, its ecosystems and biological diversity

ESA's shown in Environmentally Sensitive Areas Map (Schedule "E") Watercourses shown in Watercourse Classification Map (Schedule "F")



17.9 Environmentally Sensitive Areas

Objective:

To minimize disturbance to environmentally sensitive areas and to ensure that, where allowed, development proceeds according to established guidelines.

17.9.1 General

- ⇒ Development projects shall generally avoid environmentally sensitive areas shown in Schedule "E";
- ⇒ Applications affecting environmentally sensitive areas shall be reviewed in consultation with the B.C. Ministry of Environment and the Department of Fisheries and Oceans (where applicable);
- ⇒ Applicants may be required to provide a detailed environmental inventory study and/or environmental impact assessment in accordance with the requirements of the B.C. Ministry of Environment;
- ⇒ Applicants may be required to provide an arbourist's report and tree replacement plan, complete with security for replanting prior to issuance of a development permit;
- ⇒ Habitat protection boundaries shall be formalized through Restrictive Covenants in accordance with Section 219 of the Land Title Act.





17.9.2 Moderate to High Sensitivity Areas

⇒ Development within environmentally sensitive areas ranked moderate to high value is prohibited;

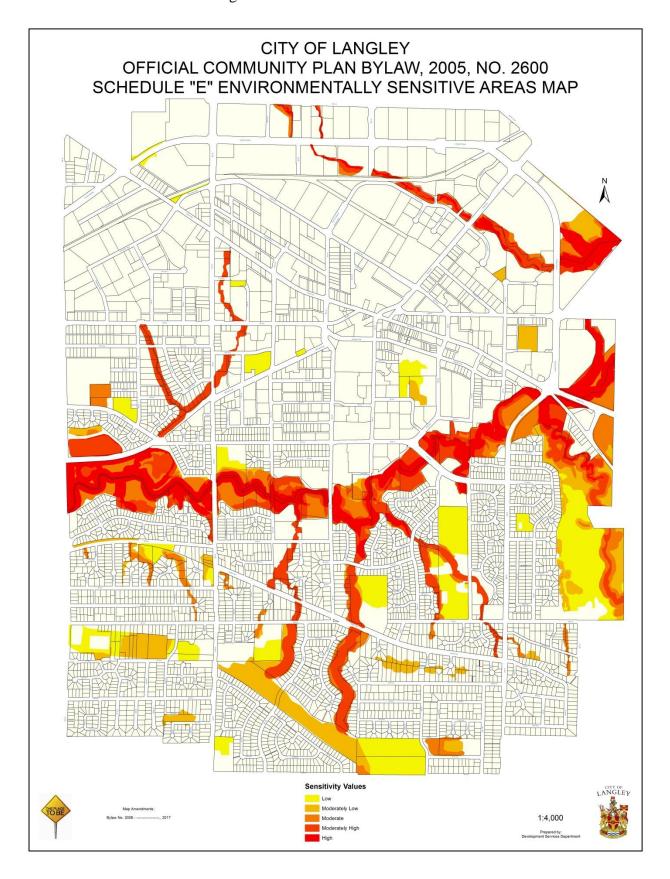
17.9.3 Low to Moderately Low Sensitivity Areas

- ⇒ Development within environmentally sensitive areas ranked low to moderately low value shall comply with the following guidelines:
 - Locate development away from sensitive habitat and features;
 - Locate and design development to protect, complement and enhance ESA values including natural areas, landforms, ecological connectivity and hydrological function;
 - Require habitat compensation at 2:1 replacement levels for any development affecting ESA's;

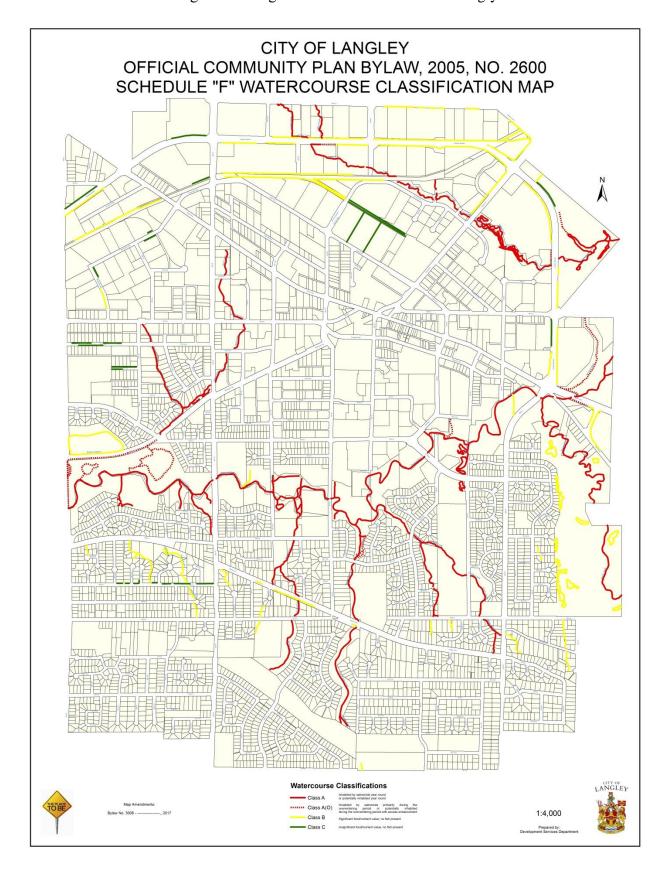
17.9.4 Riparian Areas

- ⇒ Streamside development applications shall meet the minimum setbacks under "Riparian Areas Regulation" simple assessment methods for the stream classifications in Schedule "F" as follows:
 - Class "A" Watercourse 30.0 metres
 - Class "B" Watercourse 15.0 metres
 - Class "C" Watercourse 5.0 metres
- ⇒ Where the minimum setbacks prescribed above are not accepted, streamside setbacks shall be determined by a Qualified Environmental Professional (QEP) in accordance with the "Riparian Areas Regulation".

(e) by deleting Schedule "E" – Environmentally Sensitive Areas Map and replacing it with the following:



e) by inserting the following as Schedule "F" – Watercourse Classification Map and renumbering the existing Schedules "F" to "H" accordingly:



READ A FIRST AND SECOND TIME this fifth day of Dec	cember, 2016.
APPROVAL by the Ministry of Transportation and Infrastru December, 2016.	acture on this twentieth day of
A PUBLIC HEARING, pursuant to Section 890 of the "Loc this day of, 2017.	al Government Act" was held
READ A THIRD TIME this day of 2017	
FINALLY ADOPTED this day of, 2017.	
MAYOR	
MATOR	
CORPORAT	TE OFFICER